APPENDIX A

BIBLIOGRAPHY

ILLUSTRATION SOURCES

REFERENCES

ACKNOWLEDGEMENTS

BIBLIOGRAPHY

BARRETT, Helena and PHILLIPS, John:

Suburban Style - The British Home 1840 - 1960

[Pub: MacDonald & Co. Ltd. London 1987 (1988 Reprint)]

Referenced in Sections: 5.0, 6.0

BOLGER, Paul The Dockers Umbrella - A History of Liverpool's Overhead

Railway

[Pub: Bluecoat Press Liverpool 1992 (1998 Reprint)]

Referenced in Sections: 3.0

DIXON, Roger and MUTHESIUS, Stefan:

Victorian Architecture

[Pub: Thames & Hudson Ltd London 1978]

Referenced in Sections: 6.0

HEATH, Tom : Images of England - Crosby, Seaforth and Waterloo

[Pub: Tempus Publishing Ltd Stroud 2000]

Referenced in Sections: 3.0

Photos: pp. 13

HEATH, Tom : Images of England - Crosby, Seaforth and Waterloo: The Second

Selection

[Pub: Tempus Publishing Ltd Stroud 2001]

Referenced in Sections: 3.0

LEWIS, James R. : The Birth of Waterloo

(3rd Edition – enlarged and revised by Andrew Farthing)
[Pub: Sefton Council Leisure Services Southport 1996]

Referenced in Sections: 3.0

Photos: pp 11

LONG, Helen : Victorian houses and their details – The role of publications in

their building and decoration [Architectural Press Oxford 2002]

Referenced in Sections: 7.0

MURRAY, Brenda : 200 years in Waterloo [printed by C S Digital Systems, Liverpool,

2015]

PEVSNER, Nikolaus : Buildings of England – Lancashire Vol.1 The Industrial and

Commercial South

[Pub: Penguin Books Ltd London 1st published 1969 1993

Reprint]

Referenced in Sections: 6.0

SMITH, Wilfred (Ed) : A Scientific Survey of Merseyside

[Pub: University Press Liverpool 1953]

Referenced in Sections: 2.0

STANISTREET, Jennifer & FARTHING, Andrew:

Crosby in Camera - Early photographs of Great Crosby &

Waterloo

[Pub: Sefton Council Leisure Services Southport 1995]

Referenced in Sections: 3.0, 5.0

Photos and illustrations: pp. 10, 14, 35,41

WHALE, Derek Lost Villages of Liverpool - Parts One and Two

 $(2^{nd} edition)$

[Pub: T. Stephenson & Sons Ltd Prescot 1985]

Referenced in Sections: 3.0

Websites

www.glasgowsculpture.com : Referenced in Sections: 6.0

(biography of F W Doyle-Jones)

http://archive.is/www.lancashirepioneers.com

Referenced in Sections: 6.0

(biographies of H J Austin, E G Paley and H A Paley)

ILLUSTRATION SOURCES

Page

- 10 Pottery plaque dating from 1716 Ref: Stanistreet and Farthing, p 3, Sefton Libraries
- 11 Extract of Enclosure Map of 1816 Ref: AE 7/6Lancashire Record Office from Sefton Libraries publication "The Birth of Waterloo" by James R Lewis p.31
- 12 The Beach c.1910 Information Services Department, Sefton Libraries
- 12 Potters Barn c.1918 Ref: Information Services Department, Sefton Libraries
- 12 The Original Christ Church Ref: Information Services Department, Sefton Libraries
- 13 Great Georges Road and Walmer Road (early 20th century) Ref: Heath p.97
- 13 The Town Hall c.1912 Ref: Information Services Department, Sefton Libraries
- 14 St. Andrews Presbyterian Church Ref: Information Services Department, Sefton Libraries
- 14 Waterloo Library (early 20th century) Ref: Stanistreet and Farthing p.26, Sefton Libraries
- 14 The Five Lamps Ref: Information Services Department, Sefton Libraries
- 15 Extract of 1769 Molyneux Estate Map: Ref: Lancashire Archives DDM 14/43 Litherland and Linacre 1769
- 16 Extract of 1848 Ordnance Survey Map Ref: Information Services Department, Sefton Library Services
- 27 Aerial view of Christ Church area Ref: Information Services Department, Sefton Library Services
- 35 Waterloo Road, 1937: Crosby Charter Celebrations Ref: Stanistreet and Farthing, Sefton Libraries
- 41 The original Five Lamps: Ref: Stanistreet and Farthing p.32, Sefton Libraries
- 41 The War Memorial with new Five Lamps. Ref: Information Services Department, Sefton Libraries

Other photographs, illustrations and plans supplied by Donald Insall Associates (2005) and Sefton Planning Services (2015)

Acknowledgements

Dr Ben Croxford, Historic Environment Record Officer, Merseyside Environmental Advisory Service

Brenda Murray, Local Historian

Information Services Department, Sefton Libraries

Lancashire Archives, Lancashire Record Office, Preston

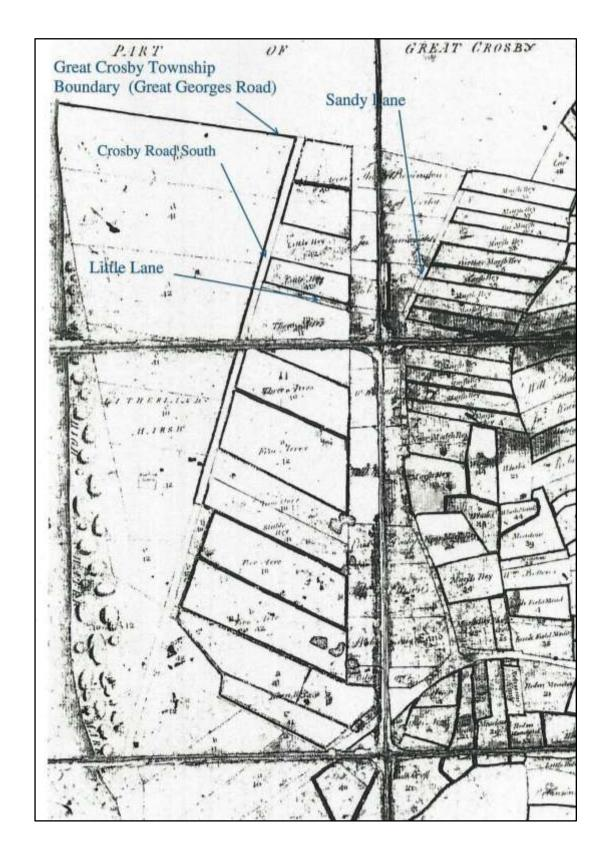
Liverpool Record Office, Central Library and Archive

APPENDIX B HISTORIC MAPS

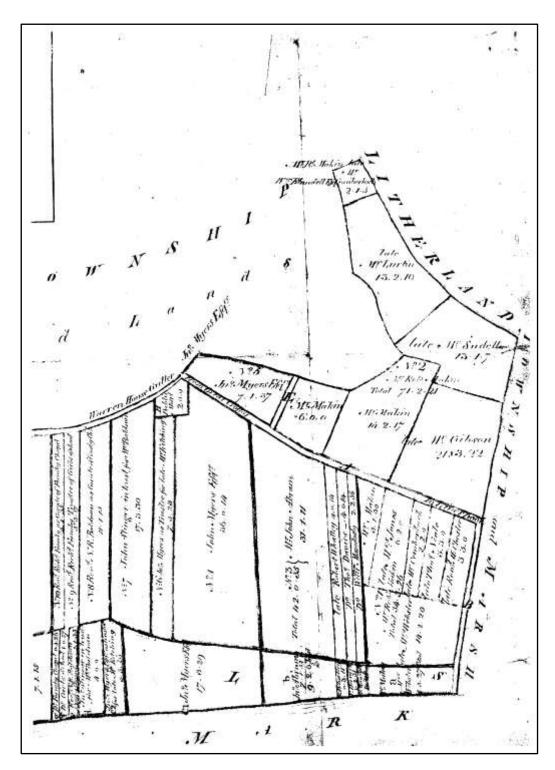
APPENDIX B

Historic Maps

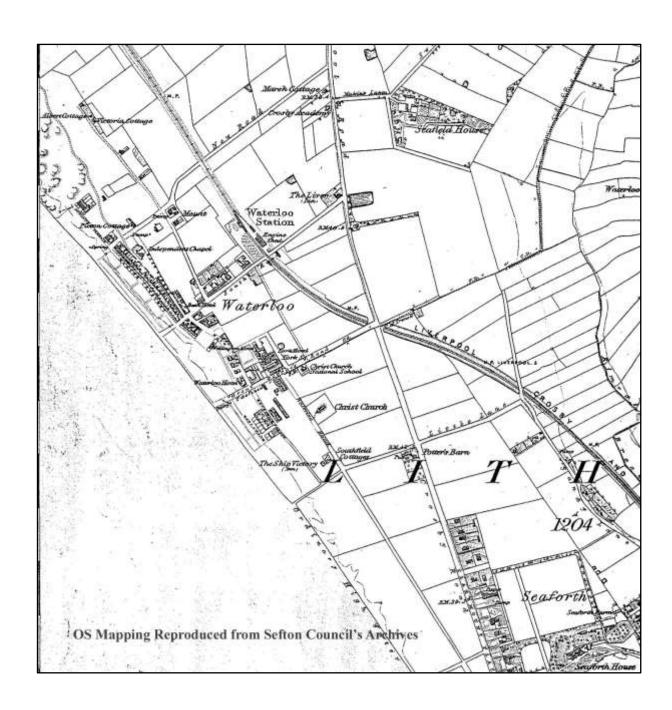
Molyneux Estate Map	1769
Great Crosby Marsh	
Enclosure Award Map	1816
Ordnance Survey Map	1848
W A Richardson Survey	1857
Ordnance Survey Map	1893
Ordnance Survey Map	1908
Ordnance Survey Map	1927
Ordnance Survey Map	1937



1769 Molyneux Estate Map (Reference: Lancashire Archives DDM 14/43 Litherland and Linacre 1769)

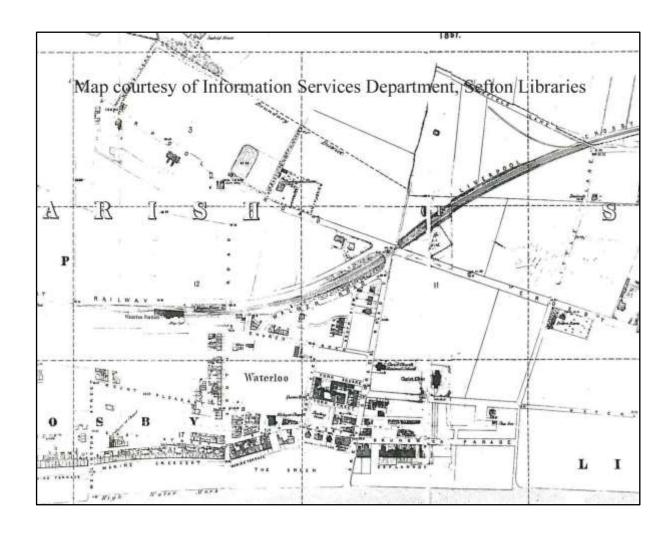


Section of the 1816 Great Crosby Marsh Enclosure Award Map (Ref: AE 7/6 Lancashire Record Office from Sefton Libraries publication "The Birth of Waterloo" by James R Lewis)



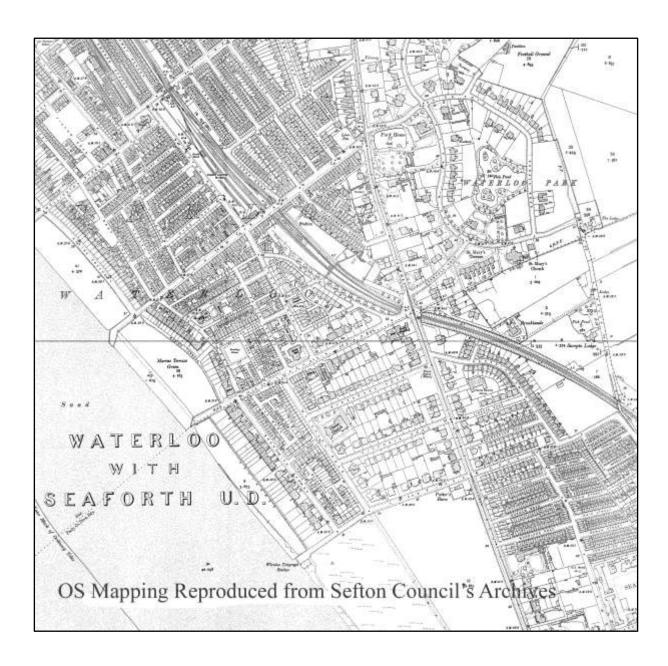
1848 OS Map of the Waterloo Area

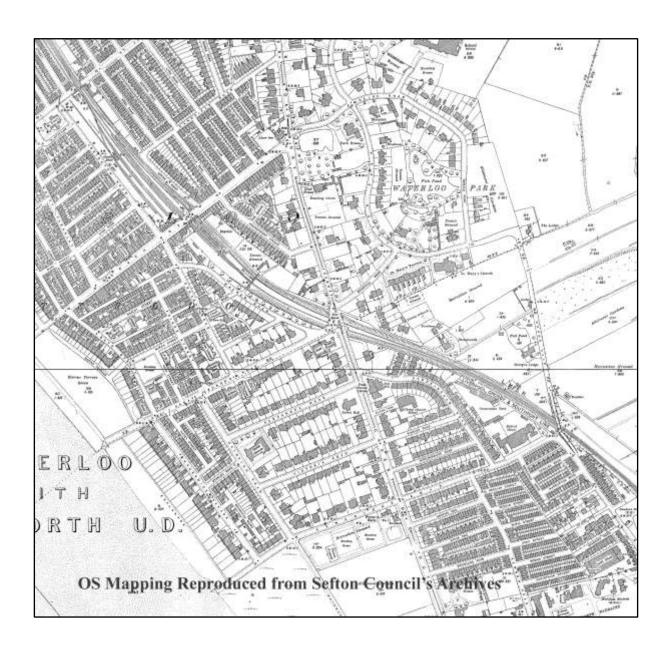
Section of the plan of the Waterloo area surveyed by W A Richardson 1857

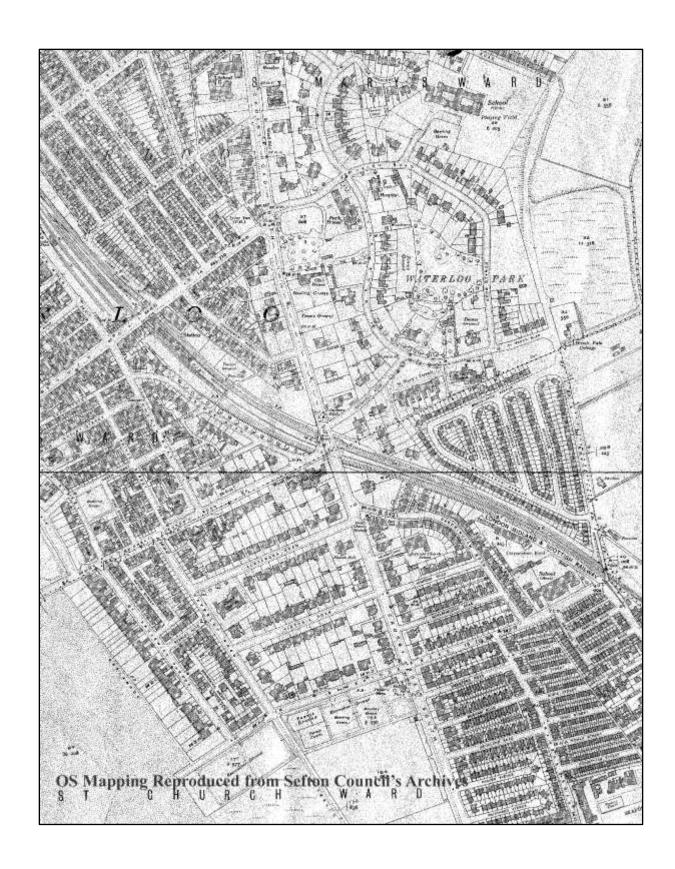




1893 OS Map of the Waterloo Area







1937 OS Map of the Waterloo Area