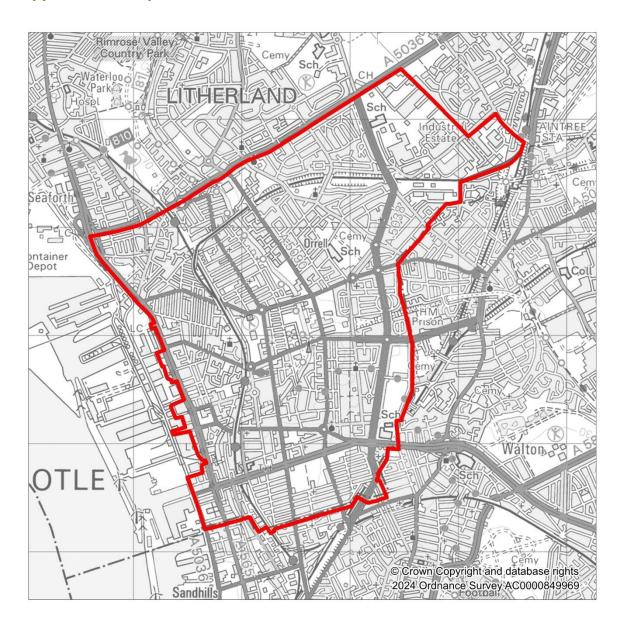


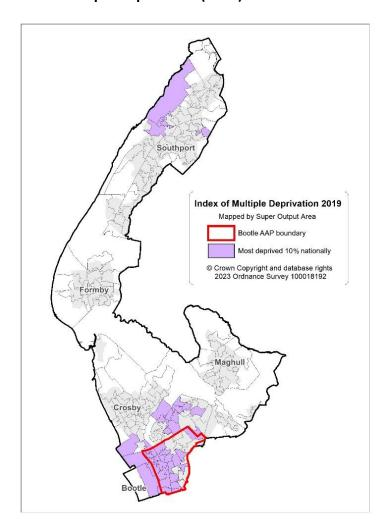
# Bootle Area Action Plan Environmental and Climate Change Topic Paper APPENDICES

**Appendix 1: Map of Bootle Area Action Plan area** 



### **Appendix 2: Indices of Deprivation Mapping (selected)**

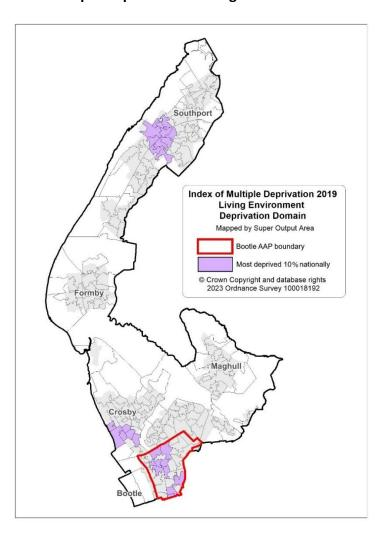
### Index of Multiple Deprivation (2019) overview



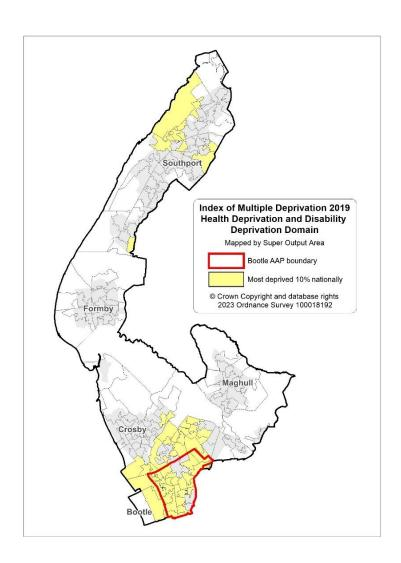
Index of Multiple Deprivation – Health Deprivation & Disability

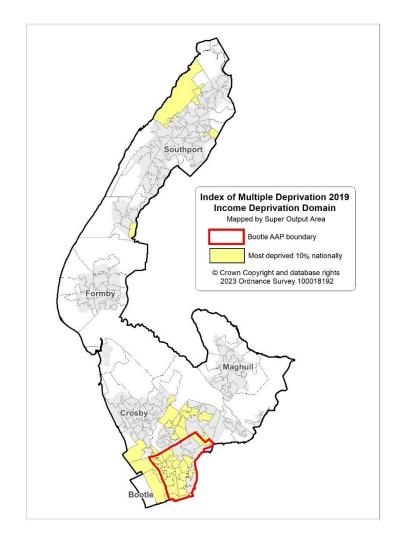
Domain

### Index of Multiple Deprivation – Living Environment Domain



Index of Multiple Deprivation – Income Domain





# Appendix 3: UU representation at Preferred Option stage (part) – evidence re water efficiency



## WATER EFFICIENCY IN NEW HOMES

Evidence to support adoption of the Building Regulations Optional Requirement for local authorities in North West England and the Midlands

### Background

Water is essential for life - yet here in the UK (as in many regions across the world) the future availability of water is a concern. The area covered by Water Resources West is an area the Environment Agency has described as having 'moderate water stress'; water scarcity/stress occurs when demand is high compared to the water that is available¹.

Population growth, climate change and environmental protection measures all put pressure on water resources and contribute to water stress in our region. On top of this, housing shortages mean that lots more housing is needed today and in the future. Hence, planning policy is a vital tool to help ensure long term sustainable management of water supplies, as well as helping protect our local rivers and wildlife. Achieving a balance between these conflicting demands is a challenge for us all.

### Water Efficiency Standards for New Homes

The Code for Sustainable Homes was launched in 2006 to help reduce UK carbon emissions and create more sustainable homes; it was the national standard for use in the design and construction of new homes in the UK and is still referred to in older Local Plans. In 2015 it was withdrawn and some of its standards were consolidated into Building Regulations including the requirement for all new dwellings to achieve a water efficiency standard of 125 litres of water per person per day (l/p/d). In the same year, the Government updated Building Regulations Part G, introducing an 'optional' requirement of 110 l/p/day for new residential development, which should be implemented through local policy where there is a clear need based on evidence. (See Appendix 1).

In 2018, Welsh Government amended building regulations so that new builds are built to a standard of 110  $l/p/d^2$ . In England however the standard of 110 l/p/d needs to be adopted as a local policy by each planning authority in its local plan before it can take effect.

In 2020, the government published a White Paper on future planning<sup>3</sup> in England. The focus is on clear requirements and standard approaches. It clear that water will remain an important consideration and that "sustainable development" will be a key test.

### The Need for Water Efficiency in New Homes

The Water Framework Directive (WFD) was adopted into UK Law in 2003. It was designed to change water management for the better by putting aquatic ecology at the heart of all management decisions. One of the most important features of the WFD is that it encourages public consultation, meaning everyone can have a say in what is needed to protect our water resources. It also takes into account the environmental, economic and social implications of any such investment/decisions.

Delivery of the WFD objectives in our region is set out in River Basin Management Plans for the Solway Tweed, North West, Dee, Severn and Humber River Basins. These documents highlight a number of issues that are affecting the achievement of the WFD objectives, one of these is the pressures from water supply. Thus, there are a variety of reasons why water efficiency is important for Local Authorities.

<sup>&</sup>lt;sup>1</sup>Water stressed areas – final classification, Environment Agency and Natural Resources Wales, July 2013

<sup>&</sup>lt;sup>2</sup>The Building (Amendment) (Wales) Regulations 2018

<sup>&</sup>lt;sup>3</sup> Planning for the future, Ministry of Housing, Communities and Local Government, August 2020

Local Authorities have a duty of care for communities and the environment and the reduction in water use can help to minimise the quantity of water taken from the environment as well as helping to control customer bills. There are some important factors to consider in this regard:

- The general Duty to Co-operate<sup>4</sup> can also apply to water efficiency and, across the region, there are several examples of exemplar project partnerships between Local Authorities and water companies.
- The National Planning Policy Framework<sup>5</sup> Section 2 requires strategic policies to make sufficient provision
  for water supplies. Section 14 of the NPPF concerns "Meeting the challenge of climate change, flooding
  and coastal change" and paragraph 149 make specific reference to water supply within this context.
  Paragraph 170 goes on the set out that planning policies and decisions should contribute to and enhance
  the natural and local environment including water. For reference we have included specific government
  guidance in relation to the optional standard in <a href="https://doi.org/10.1007/npendix2">Appendix 2</a>.
- Local Authorities must "have regard to the River Basin Management Plans and any supplementary plans in exercising their functions" and this includes taking action on water efficiency.
- The production of mains water requires significant energy and chemical inputs and hence reducing demand for water can contribute significantly to reducing carbon emissions, especially where those savings are of hot water.

### Why do we need to save water?

The areas covered by Water Resources West are classed as an area under 'water stress' by the Environment Agency (Table 1). While local planning authorities are encouraged to draw on this existing evidence to establish the need for possible action government makes clear that this should not be the only consideration – not least because current maps were not developed to establish areas where additional controls were required on new homes. A requirement for a higher water efficiency standard within a local plan should also follow on from consultation with the local water supplier and the Environment Agency. Additional reasons for the local need for action highlighted by the Environment Agency and the local water suppliers are set out below.

Table 1. Water Stress Classification for current and future scenarios¹ (L=low stress; M=moderate stress; S=serious stress). The four scenarios represent the range of pressures on water resources from climate change and future demands.

Water company area	Current Stress	Future Scenario1	Future Scenario 2	Future Scenario 3	Future Scenario 4
Dwr Cymru Welsh Water	М	М	М	М	М
Severn Trent	М	М	М	М	М
South Staffs Water	М	М	М	М	М
United Utilities	М	М	М	М	М

<sup>&</sup>lt;sup>4</sup> <u>Section 110 of the Localism Act</u> sets out the 'Duty to Co-operate'. It requires cooperation between local planning authorities and other public bodies to maximise the effectiveness of policies for strategic matters in Local Plans. Even if the formal duty is removed in future legislation, the August 2020 White Paper<sup>3</sup> makes it clear that strategic, cross-boundary issues should still be considered in the context of sustainable development.

<sup>&</sup>lt;sup>5</sup> National Planning Policy Framework, Ministry of Housing, Communities & Local Government, February 2019

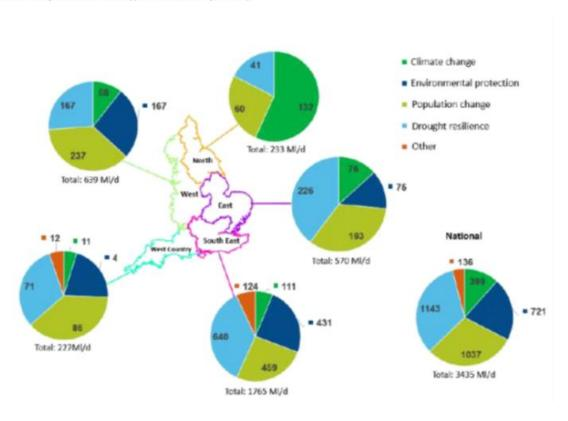
<sup>&</sup>lt;sup>6</sup> Housing Standards Review Consultation, Department for Communities and Local Government, August 2013

In March 2020, the Environment Agency published the National Framework for Water Resources<sup>7</sup>. This identifies strategic water needs for England and its regions across all sectors up to and beyond 2050. The National Framework identifies that our region faces the second highest pressures on Water Resources. Significantly, the National Framework identifies that increased consumption, driven by population increases, is the largest driver of additional water need in the region. Increased public water supply drought resilience, increased protection for the environment and the impact of climate change reducing water availability of existing supplies also have impacts on water availability (Figure 1).

Based on the best available evidence the National Framework adopted a planning assumption of reducing average per capita consumption (PCC) to 110 l/p/d by 2050 nationally. Water Resources West's projections are broadly consistent with that, with average per capita consumption reducing to 111 l/p/d by 2050<sup>8</sup>. These projections are based on forecasts made for the water companies' 2019 WRMPs.

Even with these reductions in consumption, parts of our region will need new water resources to be developed. If the planned reductions are not achieved then more significant and more costly water resources will need to be developed. It is therefore important the measures are taken across the region to support the achievement of the lower per capita consumption.

Figure 1. Extract from the National Framework<sup>7</sup> showing how population growth results in Water Resources West having the second highest pressure on water resources in England. Numbers in the pie charts show the additional water needed by 2050 due to different drivers (in Ml/d).



<sup>&</sup>lt;sup>7</sup> Meeting our future water needs: a national framework for water resources, Environment Agency, March 2020

<sup>&</sup>lt;sup>8</sup> Initial Resource Position, Water Resources West, March 2020

Public concern also highlights the need to support water saving. Surveys<sup>9</sup> of water users in North West England and the Midlands have shown that, while there is little general awareness of the issues, once informed 70% are concerned about water scarcity. In addition to running out of water, customers are worried about the potential impact on water bills, restrictions and wastage

Water Framework Directive requirements are set out in River Basin Management Plans. Water efficiency measures have a direct effect in reducing the abstraction from water bodies assessed in those plans. Abstraction in turn affects the hydrological regime of those water bodies. River Basin Management Plans for the Solway Tweed, North West, Dee, Severn and Humber River Basins identify that there are waterbodies within all those areas for which the hydrological regime does not support good status. In turn the hydrological regime can affect water quality, species and habitats.

Changes to the natural flow and level of water is identified as a significant water management issue. Reduced flow and water levels in rivers and groundwater caused by human activity (such as abstraction) can mean that there is not enough water for people to use and wildlife might not be able to survive. Reduced flow affects the health of fish and exaggerates the impacts of barriers such as weirs.

River Basin District	Percentage of surface water bodies <u>not</u> achieving good ecological status or potential	Percentage of groundwater bodies <u>not</u> achieved good quantitative status
Solway Tweed¹º	54% (305 out of 560)	28% (18 out of 64)
North West <sup>#</sup>	78% (480 out of 613)	11% (2 out of 18)
Humber <sup>12</sup>	86% (839 out of 987)	25% (13 out of 51)
Severn <sup>13</sup>	80% (604 out of 755)	21% (9 out of 42)
Dee <sup>14</sup>	73% (68 out of 93)	o% (o out of 5)

Table 2. WFD classification of waterbodies in 2015 River Basin Management Plans

### Summary of evidence on the need for the optional water efficiency standard

As we have seen above, there is a range of evidence on the water stress across the North West and the Midlands. This means there is a clear need for the 110 l/p/d water efficiency standard.

For inclusion in a local plan a local planning authority must be able to demonstrate at examination of the plan that the standard is required to address a clear need and as part of an approach to water efficiency that is consistent with a wider approach to water efficiency as set out in the local water undertaker's water resources management plan. We recommend that the following evidence is cited:

- The classification of moderate water stress for the water supplier in your area (Table 1)1.
- The National Framework for water resources noting that Water Resources West faces the second highest pressures on water resources in England due largely to population growth<sup>7</sup>.
- The National Framework for water resources planning assumption of 110 l/p/d7.
- The consistency between these planned reductions in consumption between the National Framework, Water Resources West's plans and your water supplier's WRMP<sup>8</sup>.

<sup>&</sup>lt;sup>9</sup> <u>Customer Survey for Severn Trent, Thames Water and United Utilities</u>, Verve, July 2018

<sup>&</sup>lt;sup>10</sup> River basin management plan for the Solway Tweed river basin district: 2015 update, Environment Agency and Natural Scotland, 21 December 2015

<sup>&</sup>lt;sup>11</sup> River basin management plan, Part 1: North West river basin district, Environment Agency, December 2015

<sup>12</sup> River basin management plan, Part 1: Humber river basin district, Environment Agency, December 2015

<sup>&</sup>lt;sup>13</sup> River basin management plan, Part 1: Severn river basin district, Environment Agency, December

<sup>&</sup>lt;sup>14</sup> <u>Dee River Basin Management Plan 2015 – 2021, Proposed Summary</u>, Natural Resources Wales and Environment Agency, October 2015

- High levels of public concern (70%) in the region, when informed about issues of water scarcity<sup>9</sup>.
- Reference to the WFD ecological status of water bodies in your River Basin District, with changes to flow and level recognised as a significant water management issue in the River Basin Management Plan (Table 2).

### **Water Companies**

A consequence of the population and housing growth in our region has meant that water companies have been asked to accommodate the new growth, yet at the same time their abstraction licenses are being reduced. Therefore it is vital that water companies support and are supported in initiatives to help get 110 l/p/d in planning policies across local authorities in the region, to help meet their requirement to supply their customers. The water companies in Water Resources West are Dwr Cymru Welsh Water, Severn Trent, South Staffs and United Utilities.

In preparing your local plan you should consult with your local water supply company on specific local issues.

#### New Homes

The scale of new development that is needed across our region is immense - the Government aiming for delivery of 300,000 new homes a year across England<sup>15</sup>. Within Water Resources West's region we estimate that there will be 1.6 million new properties by 2050. Yet at the same time there is need to share the already scarce water resources - therefore the need for implementing at least 110 l/p/d into local plans and policies is apparent.

### Impact on viability

The cost of installing water-efficient fittings to target a per capita consumption of 110l/d has been estimated as a one-off cost of £9 for a four bedroom house<sup>16</sup>. Research undertaken for the Welsh Government indicated potential annual savings on water and energy bills for householders of £24 per year as a result of such water efficiency measures<sup>17</sup>.

The Consumer Council for Water notes that the discretionary, tighter (building) standard of 110 l/p/d is something that should be pursued, also bearing in mind that saving water is not the only a driver of water efficiency 18. This is because water efficiency could also have a positive effect on reducing energy bills, water bills of metered customers and carbon emissions.

The Greater London Authority carried out a survey of developers to test the viability of the 110 l/p/d standard. The results of this survey 19 made it clear that those associated with the development industry did not consider that the proposed changes would have any impact on building.

Viability is also evidenced by the examples from other local authorities who have adopted the standard. South Worcestershire adopted the 110 l/p/d standard in its February 2016 local plan. The standard remains the preferred option for next local plan. See the case study below. Bromsgrove and Redditch councils cooperated to require the 110 l/p/d standard for certain developments in their plans which were adopted in January 2017. Another example is Nottingham City Council who adopted the 110 l/p/d standard for all new dwellings in January 2020.

<sup>&</sup>lt;sup>15</sup> Planning for the Future, Ministry of Housing, Communities and Local Government, March 2020

<sup>&</sup>lt;sup>16</sup> <u>Housing Standards Review Cost Impacts</u>, Department for Communities and Local Government, September 2014

<sup>&</sup>lt;sup>17</sup> Advice on water efficient new homes for England, Waterwise, September 2018

<sup>&</sup>lt;sup>18</sup> Response to Defra consultation on measures to reduce personal water use, Consumer Council for Water, October 2019

<sup>&</sup>lt;sup>19</sup> <u>Greater London Authority Housing Standards Review: Evidence Of Need</u>, David Lock Associates, May 2015

Water efficiency is therefore not only viable but of positive economic benefit to both private homeowners and tenants.

### Water Calculator

The Water Calculator was developed to help provide a working example of the calculator used for part G of the building regulations. It uses the method set out in the 'Water Efficiency Calculator for New Dwellings'<sup>20</sup>. The Water Calculator contains information on water consumption for hundreds of products, enabling quick and easy specification, without the hassle of gathering data from several product manufacturers. To access the water calculator visit: <a href="https://www.thewatercalculator.org.uk">www.thewatercalculator.org.uk</a>

### Case study

South Worcestershire's current local plan was adopted, following examination, in February 2016<sup>21</sup>. It is a major sub-regional land use plan, prepared jointly by the three South Worcestershire Councils; Malvern Hills, Worcester City and Wychavon working together. Within the local plan, policy SWDP3oc states that "for housing proposals, it must be demonstrated that the daily non-recycled water use per person will not exceed 110 l/p/d". The reasoned justification for this policy highlights the following factors:

- This policy is central to the council's response to the Framework, which advocates that local plans
  incorporate strategies to mitigate and adapt to climate change, in line with the objectives and
  provisions of the Climate Change Act 2008 over the longer term. This includes factors such as flood
  risk, water supply and changes to biodiversity.
- Without effective local planning and risk management, the consequences of climate change may also
  have a significant detrimental impact on budgets and service delivery. It may also compromise the
  Government's ability to meet the statutory requirements under the Climate Change Act 2008.
- Local planning authorities have a general responsibility not to compromise the achievement of United Kingdom compliance with the Water Framework Directive (WFD(68)) (Directive 2000/60/EC). More specifically, the local plan has to take into account the River Severn Basin Management Plan, which in itself is a requirement of the WFD. All surface water bodies need to achieve "good ecological status" by 2015.
- The Localism Act 2011 enables the UK government to require local authorities to pay if their inaction results in a failure to meet WFD requirements.
- The Localism Act 2011 also requires local planning authorities to co-operate on strategic crossboundary matters, for example the provision of water supply infrastructure, water quality, water supply and enhancement of the natural environment. Consequently, there is a need for developers to engage positively with the local water supplier to ensure that all the necessary infrastructure is secured, so as to ensure that there is no deterioration in the quality or quantity of water of the receiving water body(ies) and to avoid delays in the delivery of development.
- The 2006 Natural Environment and Rural Communities (NERC) Act imposes a duty on local planning authorities to have regard to conserving biodiversity in carrying out all of their functions.
- The South Worcestershire Water Cycle Study looks at the level of planned growth and the ability of
  the infrastructure (i.e. water supply and waste water treatment) to accommodate it without
  adversely affecting the natural water cycle. It identifies an overall shortage in future water supplies
  that necessitates the delivery of minimum water efficiency targets.
- The effective management of water is considered critical in the pursuit of sustainable development
  and communities. It reduces the impact flooding can have on the community, maintains water quality
  and quantity and helps to enhance local amenity / property value and biodiversity through the
  provision of Green Infrastructure. Effective water management also reduces the movement of water
  and sewage, thereby reducing energy requirements. Development proposals incorporating grey

<sup>&</sup>lt;sup>20</sup> Appendix A of <u>Approved Document G, The Building Regulations 2010</u>, HM Government 2015 edition with 2016 amendments

<sup>&</sup>lt;sup>21</sup> South Worcestershire Development Plan, Adopted, February 2016.

water recycling will therefore be supported and opportunities for the retrofitting of water efficiency measures will be encouraged.

The South Worcestershire Councils are currently preparing the next local plan. Following consultation its Preferred Options report<sup>22</sup> was published in November 2019. In relation to water efficiency the preferred option is to require new dwellings to meet the tighter Building Regulations optional requirement of 110 l/p/d as per the adopted policy.

#### Recommendations

There is firm evidence in across the North West and the Midlands that clearly justifies the need for more stringent water efficiency targets for new residential development. Local Authorities should consider all the factors in their local plans and we strongly recommend they adopt 110 l/p/d for water efficiency using the suggested wording below:

All new residential development must achieve as a minimum the optional requirement set through Building Regulations for water efficiency that requires an estimated water use of no more than 110 litres per person per day.

Past experience has shown that successful adoption of 110l/p/d in local plans requires the following:

- Significant engagement and consultation is required in developing local plans, including engagement with key stakeholders and public sector partners, responsible for delivering a range of services and infrastructure.
- Recommend local plans are subject to public consultations (many people are concerned about water)
  and that where appropriate, comments from the public help shape the contents of this plan and helps
  with public buy-in.
- Local plans should actively encourage the design of new buildings that minimise the need for energy
  and water consumption, use renewable energy sources, provide for sustainable drainage, support
  water re-use and incorporate facilities to recycling of waste and resources.
- 4. Local plans should have a positive approach to the adaptation of climate change
  - o by avoiding development in areas at greatest risk of flooding, and
  - o promoting sustainable drainage, and
  - o challenging water efficiency standards.

\_

<sup>22</sup> South Worcestershire Development Plan Review, Preferred Options Consultation, November 2019.

### Appendix 1. Extract from Part G of the Building Regulations

### Extract from Part G of Building Regulations

### Optional requirement

- 2.8 The optional requirement only applies where a condition that the dwelling should meet the optional requirement is imposed as part of the process of granting planning permission. Where it applies, the estimated consumption of wholesome water calculated in accordance with the methodology in the water efficiency calculator, should not exceed 110 litres/person/day.
- 2.9 The person carrying out the work must inform the BCB where the optional requirement applies.
- 2.10 As an alternative to calculating the water consumption (as paragraph 2.8), a fittings approach that is based on the water efficiency calculator methodology may be used.
- 2.11 Where the fittings approach is used, the water consumption of the fittings provided must not exceed the values in Table 2.2. If they do, the water efficiency calculator must be completed to demonstrate compliance. Similarly, where a shower is not to be provided or where a waste disposal unit, a water softener or water re-use is to be provided the water efficiency calculator must be completed.
- 2.12 Where the fittings approach is used, the notice given under regulation 37 should state "Less than 110 litres/person/day using fittings approach".

# Table 2.2 Maximum fittings consumption optional requirement level

Water fitting	Maximum consumption		
wc	4/2.6 litres dual flush		
Shower	8 l/min		
Bath	170 litres		
Basin taps	5 l/min		
Sink taps	6 I/min		
Dishwasher	1.25 Vplace setting		
Washing machine	8.17 Vkilogram		



### Appendix 2 NPPF Planning Practice Guidance Housing: optional technical standards, Water efficiency standards<sup>23</sup>

Can local planning authorities require a tighter water efficiency standard in new dwellings?

In setting out how the planning system should contribute to the achievement of sustainable development, the National Planning Policy Framework and guidance makes clear this includes planning to provide the high quality housing required to meet the needs of present and future generations, and helping to use natural resources prudently. The Framework's policies expect local planning authorities to adopt proactive strategies to adapt to climate change that take full account of water supply and demand considerations. Early engagement between local planning authorities and water companies can help ensure the necessary water infrastructure is put in place to support new development. See <a href="water supply guidance">water supply guidance</a>. The local planning authority may also consider whether a tighter water efficiency requirement for new homes is justified to help manage demand.

Paragraph: 013 Reference ID: 56-013-20150327

Revision date: 27 03 2015

### What standard should be applied to new homes?

All new homes already have to meet the mandatory national standard set out in the Building Regulations (of 125 litres/person/day). Where there is a clear local need, local planning authorities can set out <u>Local Plan</u> policies requiring new dwellings to meet the tighter Building Regulations optional requirement of 110 litres/person/day.

Paragraph: 014 Reference ID: 56-014-20150327

Revision date: 27 03 2015

### How should local planning authorities establish a clear need?

It will be for a local planning authority to establish a clear need based on:

- · existing sources of evidence.
- consultations with the local water and sewerage company, the Environment Agency and catchment partnerships. See <u>paragraph oo3 of the water supply guidance</u>
- consideration of the impact on viability and housing supply of such a requirement.

Paragraph: 015 Reference ID: 56-015-20150327

Revision date: 27 03 2015

### What are the existing sources of evidence?

Primary sources of evidence which might support a tighter water efficiency standard for new dwellings are:

- The Environment Agency <u>Water Stressed Areas Classification (2013)</u> which identifies areas of serious water stress where household demand for water is (or is likely to be) a high proportion of the current effective rainfall available to meet that demand.
- Water resource management plans produced by water companies.
- River Basin Management Plans which describe the river basin district and the pressure that the water environment faces. These include information on where water resources are contributing to a water body

<sup>&</sup>lt;sup>23</sup> https://www.gov.uk/guidance/housing-optional-technical-standards#water-efficiency-standards

Water Resources West | Water Efficiency in New Homes | v1.0

being classified as 'at risk' or 'probably at risk' of failing to achieve good ecological status, due to low flows or reduced water availability.

In addition to these primary data sources, locally specific evidence may also be available, for example collaborative 'water cycle studies' may have been carried out in areas of high growth.

Paragraph: 016 Reference ID: 56-016-20150327

Revision date: 27 03 2015

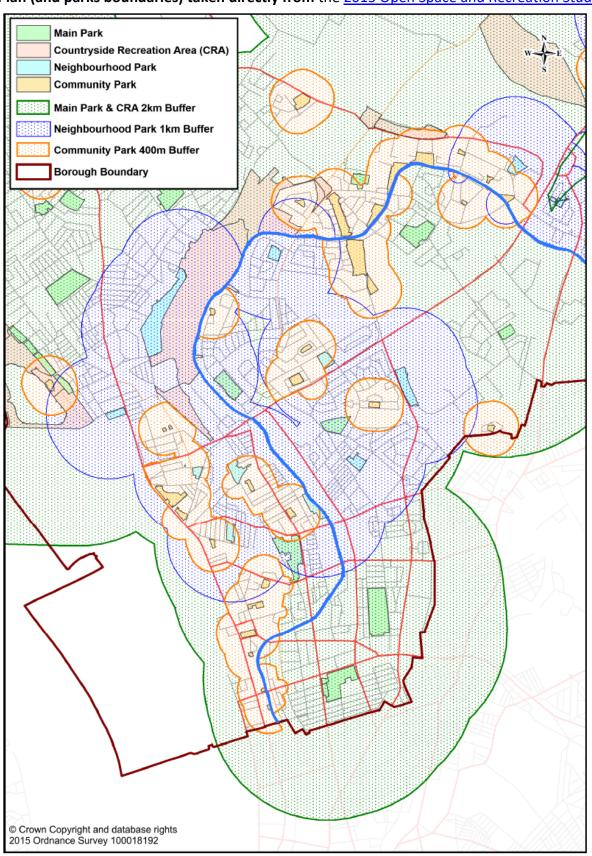
Where can I find out more about the water efficiency standard? See further information on the <u>water efficiency standard</u>.

Paragraph: 017 Reference ID: 56-017-20150327

Revision date: 27 03 2015

### Appendix 4: Map of parks accessibility in Bootle

Plan (and parks boundaries) taken directly from the 2015 Open Space and Recreation Study



# Appendix 5 BAAP24 Environmental Improvement priorities – list of potential or indicative projects

Project theme (part 5 policy BAAP24)	More minor projects (under £20,000)	Smaller scale projects (between £20,000 & £50,000)	Medium scale projects (between £50,000 and £100,000)	Larger scale projects (£100,000 or more)
It must be noted and understood that this draft list of priorities is indicative and does not in itself demonstrate a corporate commitment to any of the items listed.  It is not the role of this Topic Paper to commit the Council to any projects. There are separate, well-established processes and procedures for this. It is intended to provide more detailed and costed priorities on a rolling programme in due course. If the policy is confirmed, the Council would intend to carry out public consultation				
on a draft priorities list.				
Improving public greenspaces with emphasis on facilities, equipment and activities for children and young people	<ul> <li>More minor improvements/ maintenance repair to existing street furniture, play equipment or paths</li> <li>Implementing and running a ClubSpark programme for a tennis court over a defined period</li> </ul>	<ul> <li>Specific projects or enhancements within public greenspaces to</li> </ul>	<ul> <li>Significant enhancement to all or part of a park</li> <li>Improved drainage on a pitch site</li> </ul>	Major upgrade and refurbishment of a main park
improving small areas of under-used/left over land for community environment projects	<ul> <li>New wildflower areas, sensory gardens, growing spaces or similar within public greenspaces or school grounds</li> </ul>	<ul> <li>Specific habitat and environmental projects as part of the Sefton Greenways project.</li> <li>Improvement or creation of new habitats for biodiversity net gain (BNG)</li> </ul>	<ul> <li>Specific habitat and environmental projects as part of the Sefton Greenways project.</li> </ul>	None currently envisaged
Enhancing nature, taking account of the Local Nature Recovery Strategy [LNRS] and other Sefton priorities	<ul> <li>New wildflower areas, sensory gardens, growing spaces or similar within public greenspaces or school grounds</li> </ul>	Specific habitat projects as part of the Sefton     Greenways project. Nature recovery projects as part of LNRS implementation	Significant enhancement to all or part of a park or other greenspace	None currently envisaged
Improving priority routes between new development and existing public greenspaces	Dropped kerbs on all routes between new housing sites and parks	<ul> <li>Improving priority routes and linking greenspaces through the creation of green routes as part of the Sefton Greenways project.</li> </ul>	<ul> <li>Canal towpath resurfacing, 'gateway' improvements and signage for a significant length of the canal</li> </ul>	<ul> <li>Canal towpath resurfacing, 'gateway' improvements and signage for the canal throughout the plan area</li> <li>Implementation of corridor- based neighbourhood</li> </ul>

Project theme (part 5 policy BAAP24)	More minor projects (under £20,000)	Smaller scale projects (between £20,000 & £50,000)	Medium scale projects (between £50,000 and	Larger scale projects (£100,000 or more)	
			£100,000)		
It must be noted and understood that this draft list of priorities is indicative and does not in itself demonstrate a corporate commitment to any of the items listed.					
	per to commit the Council to any pr				
	d priorities on a rolling programme	e in due course. If the policy is con	firmed, the Council would intend	to carry out public consultation	
on a draft priorities list.					
		<ul> <li>Improvement or creation of new habitats for biodiversity</li> </ul>		interventions (active travel /accessibility/ road safety	
		net gain (BNG)		schemes) identified through	
		net gant (Bitta)		current 'walkability / School	
				Streets / Neighbourhood	
				development projects	
Projects to deal with litter/fly	●One free 'bulky goods'	Repeat of the recent	More extensive fly-tipping	Major redesign of area	
tipping	collection per set period	Bedford Road fly-tipping	reduction project	around Akenside Street to	
	within a small area	reduction project in same or		improve the environment,	
	<ul><li>Working with schools</li></ul>	new area		natural surveillance, walking	
	<ul> <li>Education projects for</li> </ul>			and cycling links and create	
	occupiers of HMOs, flatted			an environment which	
	development, small			discourages fly-tipping	
	businesses		A		
Improving the streetscape	More frequent litter     Add action on Dringity Pourton	New hedgerows, tree	None currently envisaged	None currently envisaged	
	collection on Priority Routes and main parks	planting and wildflower grassland along major dual			
	and main parks	carriageways			
		Support for street scape			
		improvements around The			
		Strand			
Tree planting in appropriate	Planting initiatives/grants	Planting initiatives/grants	None currently envisaged	None currently envisaged	
locations	on small sites, schools etc	on small sites, schools, road			
		verges, greenspaces etc			
Supporting community and	• Grants of up to £5,000 to	<ul> <li>None currently envisaged</li> </ul>	None currently envisaged	None currently envisaged	
'friends of' groups who help	community groups for				
manage and maintain local	specific schemes / tools /				
parks	capacity building				

Project theme (part 5 policy BAAP24)	More minor projects (under £20,000)	Smaller scale projects (between £20,000 & £50,000)	Medium scale projects (between £50,000 and £100,000)	Larger scale projects (£100,000 or more)
It is not the role of this Topic Pa	od that this draft list of priorities is per to commit the Council to any pred priorities on a rolling programme	rojects. There are separate, well-e	stablished processes and proced	ures for this. It is intended to
Other projects that would improve the local environment.	Working with Registered Providers to secure and part fund projects on greenspaces they manage	<ul> <li>Air quality linked initiatives with local schools, e.g. green walls and air quality monitoring</li> <li>Retro fit rain garden projects, especially in areas are higher risk of surface water flooding</li> <li>Contribution to electric vehicle infrastructure provision within plan area</li> </ul>	None currently envisaged	<ul> <li>Implementation of measures to enhance walking, cycling and public transport accessibility – particularly to support/enhance:         <ul> <li>the overall Strand regeneration,</li> <li>the potential for Bootle Town Centre as an Everton fan zone; and</li> <li>the current Bootle School Neighbourhood / Walkability projects</li> </ul> </li> </ul>

### Appendix 6: Derivation of open space /BAAP24 commuted sums

### Green Space, Trees and Development Supplementary Planning Document (2008)

Extract from Appendix 1- Justification of commuted sums and how they are calculated

### Public green space

- A1.8 The commuted sum is £1,815.00 at 2011/2012 prices. We adjust the figure each year in line with the consumer price index to take account of inflation.
- A1.9 The amount requested is based on a contribution towards the cost of enhancing parks and equipped children's play areas; establishment costs over a 3 year period; and average maintenance costs. Historically this has been what most green space commuted sums have been spent on. The commuted sum also includes a charge for the costs of administering the sum
- A1.10 We recognise that our commuted sum is a guideline, however it is the figure we would normally charge unless there are exceptional circumstances as set out in section 5.

  A1.11 Of the total of the commuted sum per home (100%):
  - 75% is for a contribution towards the costs of improving existing public parks and playspaces (earth modeling, footpath construction, surfacing, benches, grass areas, other planting, new play equipment);
  - · 10% is for 3 years' establishment;
  - 10% is for maintenance (for up to 10 years); and
  - 5 % is for the costs of administering the commuted sum.
  - A1.12 Sefton's Legal Department also charge an additional fee for preparing legal agreements ('section 106' planning obligations), on an agreed scale of charges. For more complex agreements mostly those which include affordable housing additional sums may be requested to cover the costs of obtaining advice from external expert consultants, legal and administration costs.
  - A1.13 Park and/or playspace enhancement is likely to remain important although we recognise that increasingly green space monies may be used to enhance quality or accessibility of other types of green space, such as:
    - · Nature enhancements (on self-contained sites or parts of other types of sites;
    - Pitches (including improvements to changing accommodation where this will help to increase pitch capacity);
    - Allotments:
    - · Interpretation boards and linked publicity;
    - Access improvements such as directional signs or surfacing and paving, making safer crossing points on roads or changes to 'access controls' to parks;
    - Other green space improvements.
  - A1.14 While commuted sums for trees can only be spent on new tree planting, in exceptional circumstances we may spend some green space sums on tree provision if we find that this is the highest priority or most suitable green space provision in an area.

### 2017 Open Space Supplementary Planning Document

(see open space spd -2017- 2024-25s106rate.pdf)

Extract from Appendix 1- Justification of commuted sums and how they are calculated

### **Appendix C: Commuted sums**

C1. Commuted sums would be secured as part of planning obligations (legal agreements) made under section 106 of the 1990 Town and Country Planning Act (as amended).

### What is the commuted sum?

Off-site enhancements of existing public open space would be funded by **commuted sum payments** of £2,680 $^*$  per new-build home (at 2024-25 prices).

Additional sums are likely to be sought if there are site-specific requirements which are necessary to make the development acceptable.

- C2. Examples of site specific requirements where these additional commuted sums are likely to be sought include:
  - A strong landscape structure when the allocated site boundary is adjacent to the Green Belt or other strategic open area; or other site-specific reasons, e.g. in relation to Local Plan policies HC7 'Education and care institutions', EQ1 'Healthy Sefton' and heritage policies NH9-NH15.
  - Path and cycleway links where housing sites need to be linked appropriately to the existing network (including sites where this is required in site-specific policies or Appendix 1 of the Local Plan)
  - Designated flood risk areas and sustainable drainage systems(SuDS) where the site or new
    public open space has existing flood risk or surface water issues which require mitigation, or
    where there is a requirement in site-specific policies or Appendix 1 of the Local Plan in
    relation to opportunities to reduce flood risk in the wider area, or for flood storage or SuDS
    areas to be provided within Proposed Open Space
  - Habitat creation or enhancement including where there is a requirement in site-specific policies or Appendix 1 of the Local Plan for habitat creation or enhancement including within Proposed Open Space
  - Additional, specific enhancements or contributions towards proposals to offset the impact
    of increased recreational pressure on the internationally important nature sites on the
    Sefton Coast.

The commuted sum may be used as the basis for **bonds in phased development**, as set out in Section 4 of the SPD.

C3. Where specific proposals for enhancement of existing public open space have been drawn up, costed and agreed by Sefton Council, commuted sums would relate to these proposals. This includes bonds for phased development, as set out in section 4 of this SPD.

<sup>\*</sup> adjusted each year in line with inflation.

### 2017 Open Space Supplementary Planning Document

(see open space spd -2017- 2024-25s106rate.pdf)

Extract from Appendix 1- Justification of commuted sums and how they are calculated

### How has the commuted sum been calculated?

C4. The baseline commuted sum of £2,050 (2017-2018 prices) is carried forward from the 'Green space, trees and development' SPD (2008). This sum has been adjusted each year to reflect inflation rates, and this annual adjustment would continue (£2,680 in 2024-2025). This sum has been used successfully to secure public open space in Sefton since 2008 and it is considered appropriate to apply a rate that continues to provide open space of the same high quality in the future, irrespective of who provides or manages it. However, this is likely to be a minimum figure since additional site specific requirements are only identified at the planning application (or preapplication) stage and it is impossible to calculate the final commuted sum for a particular scheme in advance. No maximum figure is therefore proposed. The Council is aware that planning obligations must meet the tests set out in para 204 of the National Planning Policy Framework and the SPD makes this clear in paragraph 4.3.

### How will the commuted sum be spent?

- C5. It is intended the total of the commuted sum per new home (100%) would be split in the following way, broadly in line with this previous SPD:
  - At least 65% towards the costs of improving existing public parks, play spaces or public open space as set out in paragraph 3.19 of the SPD,
  - Up to 10% contribution towards an initiative forming part of a strategic approach to managing visitor pressure on the Sefton Coast as set out in paragraph 1.2 of the SPD,
  - 10% for 3 years' establishment,
  - 10% for maintenance (for up to 10 years), and
  - 5 % for the costs of administering the commuted sum.
- C6. Sefton's Legal officers may also charge an additional fee for preparing legal agreements ('section 106' planning obligations), on an agreed scale of charges. For more complex agreements additional sums may be requested to cover the costs of obtaining advice from external expert consultants, legal and administration costs.

### What if the applicant does not agree with this commuted sum assessment?

C7. If the applicant does not agree with the final commuted sum calculation for a site, they should provide designs and costs for the public open space and any related requirements such as those in site-specific policies or Appendix 1 of the Local Plan and in relation to associated Proposed Open Space to demonstrate, to the satisfaction of the Council, the total alternative costs.

### Commuted sum rates over time

